The FAO-UN Women partnership to support countries in producing sex-disaggregated data on agricultural landownership: SDG indicator 5.a.1

Pietro Gennari^a, Papa Seck^b, Margarita Guerrero^{a,*}, Irene Toma^a and Raymond Shama^a Food and Agriculture Organization of the United Nations, Rome, Italy ^bUN Women, New York, NY, USA

Abstract. At the beginning of 2021, the global SDG database contained values of the indicator 5.a.1¹ for only 10 countries. To address this gap, UN Women and FAO launched a concerted effort to accelerate national reporting on the indicators through a multi-pronged strategy. Starting in mid-2021, the initiative supported 10 pilot countries in Asia, the Pacific and Latin America to assess their data systems and determine the suitability of existing data collection vehicles for gathering the required data. The ultimate objective was to integrate an appropriately designed short module in an ongoing national survey in a large number of countries. In addition, the FAO-UN Women initiative developed methods for generating proxy measures from internationally-supported national surveys that gather information on agricultural land ownership but not sufficient enough to estimate 5.a.1 according to the internationally agreed methodology endorsed by the UN Statistical Commission. This exercise provided new initial estimates for use in global reporting for 23 countries. This paper describes the FAO-UN Women efforts, demonstrating how they have increased the capacity of national statistical systems to collect data for estimating 5.a.1. The paper offers recommendations on how existing surveys and agricultural censuses can integrate the necessary data to accurately produce indicator 5.a.1, drawing from the technical results of the work with pilot countries.

Keywords: Integrated household and agricultural surveys, land rights, alienation rights, proxy respondents, proxy measures

1. Introduction

The 2030 Agenda and its Sustainable Development Goals (SDG) is currently one of the main references for national, regional and global development policies and programmes and will continue to be so at least until 2030. However, almost halfway into its implementation period, many countries are still struggling to produce

the basic data and indicators required to track progress towards the SDGs targets.

As of February 2022, only 59% or 136 of the 231 unique SDG indicators had data for more than 50% of countries (the so-called Tier 1 indicators) while the remaining 39% (91) of the indicators are still classified in the Tier 2 category (i.e., indicator is conceptually clear, has an internationally established methodology and standards are available, but data are not regularly produced by countries).² One such tier 2 indicator is

^{*}Corresponding author: Margarita Guerrero, Food and Agriculture Organization of the United Nations, Rome, Italy. Tel.: +1 9173065608; E-mail: Margarita.Guerrero@fao.org.

¹SDG indicator 5.a.1 – (a) Percentage of people with ownership or secure rights over agricultural land (out of total agricultural population), by sex; and (b) share of women among owners or rights-bearers of agricultural land, by type of tenure.

²Four indicators have multiple tiers (i.e. different components of the indicator are classified into different tiers). Information on the tier classification of the global SDG indicators is available at https://unstats.un.org/sdgs/iaeg-sdgs/tier-classification/.

indicator 5.a.1 - (a) Percentage of people with ownership or secure rights over agricultural land (out of total agricultural population), by sex; and (b) share of women among owners or rights-bearers of agricultural land, by type of tenure.

As of March 2021, the SDG global database had data for only 10 countries for this indicator. Major reasons for this lack of data include its novelty and hence the absence in most countries of standardized data collection vehicles gathering the necessary information for its regular production and the associated need for transferring the relevant knowledge and capacity to adopt the newly developed methods and tools.

This paper highlights results so far obtained by the UN Women and FAO concerted efforts to accelerate national reporting on the indicators through a multipronged strategy. Starting in mid-2021, the initiative supported 10 pilot countries in Asia, the Pacific and Latin America to assess their data systems and determine the suitability of existing data collection vehicles for gathering the required data. The ultimate objective was to integrate an appropriately designed short module in an ongoing national survey in a large number of countries, taking into consideration the representativity of the sample and the feasibility of collecting accurate data from proxy respondents, rather than directly from the women owning land, as recommended by the guidelines developed by the EDGE project.³ As a result of these assessments, by the end of the project in 2021, four pilot countries developed questionnaires for integrating 5.a.1 as part of their preparations for the census of agriculture or for testing in agriculture surveys. All other countries had identified feasible data collection vehicles with proposals for action plans on their implementation.

In addition, the FAO-UN Women initiative developed methods for generating proxy measures from internationally-supported national surveys that gather information on land ownership but not sufficient enough to estimate 5.a.1 according to the internationally agreed methodology endorsed by the UN Statistical Commission. This exercise provided initial estimates for use in global reporting for 23 additional countries. The aim is to provide countries with tools to use existing data for generating estimates and provide guidance on how to address challenges in integrating 5.a.1 data requirements in these surveys, such as when they are the only feasible options in a reporting period.

The paper describes the methodological developments and studies which were undertaken and highlights the resulting increase in capacity of countries to monitor progress in achieving SDG Target 5.a- Undertake reforms to give women equal rights to economic resources, as well as access to ownership and control over land and other forms of property, financial services, inheritance and natural resources, in accordance with national laws.

Section 2 provides a definition of the indicator and a discussion of the key data inputs needed for its estimation. The status of data availability of the indicator based on information in the July 2022 version of the SDG Global Database⁴ is provided here. Section 3 highlights results of the FAO-UN Women partnership initiative. The instruments and protocols used were aligned to those developed and employed in parallel capacity development initiatives supported by FAO. These are the 50x2030 Initiative to Close the Agricultural Data Gap⁵ and the integrated land tenure module⁶ for joint and harmonized data collection of indicators 5.a.1 and 1.4.2.⁷ These two are well documented in [1–4], respectively, and are briefly described here. All three collectively aim to contribute, in a coordinated and collaborative fashion, to increase the data production for 5.a.1 through statistical surveys. Section 3 details initial results from the the UN Women-FAO Support to national statistical systems to report on SDG indicator 5.a.1. Section 4 concludes and indicates ways forward.

2. Indicator SDG 5.a.1- definition, concepts, classifications and data availability

This section defines indicator SDG 5.a.1 and the basic concepts and terms. Details are included in the Annex which is based on the official metadata for the indicator [5].

³United Nations. 2019. Guidelines for producing statistics on asset ownership from a gender perspective. New York.

⁴The updated SDG data is available online @ https://unstats.un.org/sdgs/dataportal/database and a history of the updates is available online @ https://unstats.un.org/sdgs/indicators/SDG_Updateinfo.xlsx.

⁵The 50x2030 initiative to close the agricultural data gap is a multipartner program focusing on building strong nationally representative survey programs to bridge the agricultural data gap in 50 countries by 2030.

⁶FAO; The World Bank; UN-Habitat. 2019. Measuring Individuals' Rights to Land: An Integrated Approach to Data Collection for SDG Indicators 1.4.2 and 5.a.1.

⁷SDG indicator 1.4.2- Proportion of total adult population with secure tenure rights to land, (a) with legally recognized documentation, and (b) who perceive their rights to land as secure, by sex and type of tenure

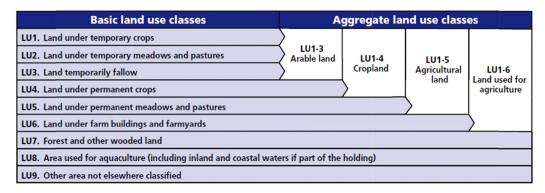


Fig. 1. Classification of land use (WCA 2020).

2.1. Definition and concepts

The indicator consists of two sub-indicators. Sub-indicator 5.a.1 (a):

No. of people in agricultural population with ownership or secure rights over agricultural $\frac{\text{land}}{\text{Total agricultural}} = \times 100, \text{by sex}$ population

Sub-indicator 5.a.1 (a) measures the prevalence of people in the agricultural population with ownership or secure rights over agricultural land, disaggregated by sex

Sub-indicator 5.a.1 (b):

Number of women in the agricultural population with ownership or secure rights over agricultural land $\frac{\text{Total in the agricultural}}{\text{Total in the agricultural}} = \frac{\times 100, \, \text{by}}{\text{type of tenure}}$ population with ownershipover or secure rights over agricultural land

Sub-indicator 5.a.1 (b) focuses on gender parity, measuring the extent to which women are disadvantaged in ownership or secure rights over agricultural land.

Concepts and terms:

The basic concepts and terms essential for computing SDG indicator 5.a.1 are the following:

- (1) Agricultural land.
- (2) Agricultural household.
- (3) Agricultural population.
- (4) Ownership or secure rights over agricultural land. *Agricultural land*. Land is considered 'agricultural land' according to its use. The classes and definitions of land use are based on the classification of land use

for the agricultural census recommended by the World Programme for the Census of Agriculture 2020.⁸

As shown in Fig. 1, agricultural land is a subset of the total land of a country. In particular, agricultural land includes LU1–LU5. Since indicator 5.a.1 focuses on agricultural land, it *excludes* all the forms of land that are not considered for 'agricultural' use, namely: LU6–LU9.

Agricultural household. Ownership or secure rights over agricultural land are specifically relevant to individuals whose livelihood relies on agriculture. These individuals are identified by way of whether their household⁹ can be classified as an agricultural household which for purposes of calculating indicator 5.a.1 is defined as follows:

 At least one member of the household operated land for agricultural purposes or raised livestock over the past 12 months regardless of the final purpose of production.

and

 At least one member of the household operated land for agricultural purposes or raised livestock as an own-account worker.

Agricultural population. The reference population for indicator 5.a.1 is the population of *adult individuals living in agricultural households* (as defined above). For purposes of international comparability, the recommended definition of "adult" is a person who is 18 years old or older. Once a household is classified as an

⁸FAO. 2015. World Programme for the Census of Agriculture 2020- Volume 1: Programme, concepts and definitions. FAO Statistical Development Series 15, paras 8.2.13–8.2.28.

⁹Household is defined according to the United Nations Principles and Recommendations for Population and Housing Censuses, Revision 3 @ https://unstats.un.org/unsd/publication/seriesM/Series_M67rev3en.pdf.

'agricultural household', *all* the adult household members are considered as part of the reference population (to be referred to simply as the "agricultural population" in this document).

Ownership of agricultural land and secure rights over agricultural land.

To determine whether an individual is said to have ownership or secure rights to agricultural land three conditions (proxies) should be considered:

Formal documentation:

Proxy 1- Presence of legally recognised documents in the name of the individual

Alienation rights:

Proxy 2- Right to sell

Proxy 3- Right to bequeath Agricultural population. The reference population for indicator 5.a.1 is the population of adult individuals living in agricultural households (as defined above). For purposes of international comparability, the recommended definition of "adult" is a person who is 18 years old or older. Once a household is classified as an 'agricultural household', all the adult household members are considered as part of the reference population (to be referred to simply as the "agricultural population" in this document).

Ownership of agricultural land and secure rights over agricultural land.

To determine whether an individual is said to have ownership or secure rights to agricultural land three conditions (proxies) should be considered:

Formal documentation:

Proxy 1- Presence of legally recognised documents in the name of the individual

Alienation rights:

Proxy 2- Right to sell

Proxy 3- Right to bequeath

Legally recognized or formal documentation. Proxy 1 refers to the existence of any document that an individual can use to claim property rights before the law over an asset by virtue of the individual's name being listed as owner/co-owner or holder/co-holder on the document.

Alienation rights. In the absence of formal written documentation alienation rights over land, can serve as a proxy for ownership or secure rights. Alienation is defined as the ability to transfer a given asset during one's lifetime (Proxy 2- right to sell) or after death (Proxy 3- right to bequeath).

The "right to sell" refers to the ability of an individual to permanently transfer the asset in question in return for cash or in-kind benefits. The "right to bequeath" refers to the ability of an individual to pass on the asset in question to other person(s) after their death.

The official methodology recommends that data on all three proxies be collected for purposes of compiling indicator 5.a.1.

Key challenges in operationalizing the conceptual bases for the indicator.

Based on the work done with countries since 2021 and the development of methods for proxy measures, some challenges have been identified. These include:

- Differentiating the different types of land to ensure that only agricultural land is included. In nonagricultural surveys where questions are included, interviewers would need training to understand the concept of agricultural land.
- 2. Concept of agricultural household in general agricultural statistical surveys is broader than that used in the definition of 5.a.1. The definition for 5.a.1 requires individual-level information on the employment status and sector of employment of household members.
- 3. The reference population the agricultural population for purposes of compiling 5.a.1 differs from that for general agricultural statistical surveys as a result of the difference in the definitions of agricultural households. A household roster is needed to identify each member of the agricultural population which is not always part of the protocol for agricultural surveys.
- Definition of and lists of formal documentation. Countries currently do not have a statistical standard that defines the coverage of formal documentation of agricultural land.
- 5. It is challenging to operationalize the definition of ownership of and secure rights to agricultural land for purposes of data collection. In addition, differences in legal systems and how legal systems protect rights to agricultural land across countries poses challenges in providing comparable statistics across countries.
- 6. Counting owners of agricultural land requires data at the individual level. The issue of who should provide the data whether a proxy respondent or the individual directly has been studied with recommendations for obtaining the data directly from the individual. However, operationally most statistical surveys use proxy respondents.

In Section 3, some options for addressing these challenges drawn from results of country work are indicated.

2.2. Indicator availability in the SDG global database

The July 2022 edition of the SDG Global Database includes at least one data point on SDG 5.a.1 for 36

countries from Africa (23), Asia (8), Americas (3), Europe (1) and Oceania (1). The data sources are summarized in Table 1. The indicator values from the Demographic and Health Survey (28) and the Enquete Harmonisee Sur Les Conditions De Vie Des Menages (EHCVM) (6) are proxy measures. The proxy measure methodologies for these two surveys are described in Sections 3.3.2 and 3.3.3, respectively.

3. Partnerships for SDG indicator 5.a.1

This section describes work done by FAO, the custodian agency of SDG indicator 5.a.1, in partnership with other UN Organizations, to promote and strengthen the country capacity to collect data for the generation of 5.a.1.

3.1. The 50x2030 initiative to close the agricultural data gap

The 50x2030 Initiative to Close the Agricultural Data Gap is a multi-agency effort that addresses current shortcomings in the quality and persisting gaps in the availability of agricultural data. The strategy is to transform country data systems in 50 countries in low- and lower-middle income countries to enable them to produce fundamental agricultural and rural data through the use of integrated household and agricultural surveys by 2030. This initiative is implemented through a unique partnership between the World Bank, the Food and Agriculture Organization of the United Nations and the International Fund for Agricultural Development. For more information on the 50x2030 Initiative, refer to [1–3].

As detailed in [2], to achieve stronger agricultural and rural data systems, activities are designed around three interrelated components – development of tools and methods, data production and data use. In particular, the development of tools and methods and data production activities prioritize the production of SDG priority indicators, among which is SDG 5.a.1. Key methodological approach is the conduct of integrated survey programs – an Agricultural Survey Programme and an Integrated Agricultural and Rural Survey Programme. The Agricultural Survey Programme collects data through integrated questionnaires (the Farm Income, Labor, and Productivity Questionnaire and the Non-Farm Income and Living Standards Household Questionnaire) that allows for the production of SDG indicators 1.4.2, 2.3.1, 2.3.2, 2.4.1 and 5.a.1 every three years [2,3].

A guide to incorporating the data requirements for indicator 5.a.1 into its standard survey tools has pre-

pared a guide [6] that describes the 50x2030 survey system, explains which questionnaires include SDG indicator 5.a.1 questions, and provides an overview of these questions.

Through the Annual Agricultural Surveys conducted in 2018 and 2019, Uganda has produced estimates of the SDG 5.a.1 sub-indicators [4]. With 50x2030 support, Senegal and Cambodia will have estimates based on the data collections undertaken from 2021 onwards.

3.2. Joint survey instrument for SDG indicators 5.a.1 and 1.4.2

As described in Section 2, SDG indicator 5.a.1 measures gender equality in ownership and secure tenure rights over agricultural land. SDG indicator 1.4.2 also measures tenure security through two sub-indicators – certification of tenure rights through legally recognized documents and security of tenure through a 'perception-based' measure The differences between the two indicators are: indicator 1.4.2 considers all types of land, regardless of their use; it covers the entire adult population; and measures tenure rights with legal documents and perceptions. However, the indicators when taken together provide a range of statistics on individual-level land tenure rights and associated tenure security, disaggregated by sex. In addition, these share similar data requirements.

In order to benefit from this overlap, by supporting integrated and cost-effective data collections, the custodian agencies of the two indicators (FAO for 5.a.1; World Bank and UN-Habitat for 1.4.2) worked together on a harmonized questionnaire instrument to collect the data required for both indicators simultaneously. The instrument is designed for integration into nationally representative surveys - both non-agricultural and agricultural household surveys (e.g., budget surveys, Living Standards Measurement Survey, Multiple Indicator Cluster Survey, Demographic and Health Survey). Recommended five versions are described in [7]. The module has been integrated into the package of standard modules of the 50x2030 initiative; the questions for both indicators have been integrated in some of the most recent LSMS-Integrated Surveys on Agriculture surveys, with adaptations to fit the structure of the surveys, namely in the surveys collected in Tanzania, Malawi, Ethiopia and Nigeria.

3.3. UN Women-FAO Partnership on SDG 5.a.1

In 2020, UN Women and FAO commenced collaborating in providing support to countries to accelerate the

Table 1
Data sources of available data on indicator 5.a.1 (July 2022)

Country	Year	Household surveys (lsms-type)	Agricultural surveys	Demographic and health surveys (DHS)	Enquete harmonisee sur les conditions de vie des menages (EHCVM)	Other
Afghanistan	2015			DHS		
Albania	2017			DHS		
Armenia	2015			DHS		
Benin	2017			DHS		
	2018				EHCVM	
Burkina faso	2014	Enquête multisectorielle Continue				
	2018				EHCVM	
Burundi	2016			DHS		
Cambodia	2009	Household				
		socio-economic Survey				
a	2014			DHS		
Cameroon	2015			DHS		
a	2018			DHS		
Chad	2014	- A. 11		DHS		
Côte d'ivoire	2018	Enquête multisectorielle Continue				
Ethiopia	2014	Ethiopian rural Socio-economic survey				
	2016			DHS		
	2019	Ethiopian rural Socio-economic survey				
Ghana	2017	Agricultural survey				
Guatemala	2014			DHS		
Guinea-bissau	2018				EHCVM	
Haiti	2016			DHS		
India	2012					India human development
	2015			DHS		survey
Indonesia	2013			DHS		
Lesotho Liberia	2014 2020			DHS DHS		
Malawi	2020	Integrated household panel		DHS		
	2015	Survey		DHS		
	2015	Fourth integrated		DUS		
	2017	Household survey				
	2020	Fifth integrated household Survey				
Mali	2018	Survey		DHS		
Man Myanmar	2018			DHS		
Myanmar Nepal	2015			DHS		
Nepai Niger	2016	National survey on		טחט		
Migel	2011	household and living conditions				
	2014	National survey on household and living				
	2019	conditions			EUCVM	
Nigeria	2018 2013	General household survey Panel-wave 2			EHCVM	
	2016	General household survey Panel-wave 3				
	2018	1 41101 11410 3		DHS		

Table 1, continued

Country	Year	Household surveys (lsms-type)	Agricultural surveys	Demographic and health surveys	Enquete harmonisee sur	Other
			•	(DHS)	les conditions de	
					vie des menages	
					(EHCVM)	
	2019	General household				
		survey Panel-wave 4				
Peru	2014		Encuesta nacional			
			Agropecuaria			
	2016		Encuesta nacional			
			Agropecuaria			
	2017		Encuesta nacional			
	2010		Agropecuaria			
	2018		Encuesta nacional			
Rwanda	2014		Agropecuaria	DHO		
	2014			DHS	EHCVM	
Senegal	2018 2019			DHS	EHCVM	
Sierra leone	2019			DHS		
Togo	2019			מחט	EHCVM	
Uganda	2016			DHS	EHCVM	
Oganda	2018		Annual	DIIS		
	2010		Agricultural			
			Survey			
United republic	2009	National panel survey	Sur vey			
Of tanzania		r				
	2011	National panel survey				
	2013	National panel survey				
	2015	National panel survey				
	2016	- ·		DHS		
Zambia	2018			DHS		
Zimbabwe	2015			DHS		

increase in the number of national statistical systems (NSSs) who produce or are in a position to produce estimates of SDGi- 5.a.1 in 2021–2022 and, in addition, increasing the number of NSSs who have the capacity and are in a position to produce estimates during the period 2023–2025. The strategy is to assist the National Statistical Offices (NSOs) and other relevant national institutions (including ministries of agriculture and women) responsible for producing and using official statistics in general, and SDG indicator 5.a.1 in particular, to apply the internationally recommended methodology and prepare technical and action plans for mainstreaming data collection for estimating the indicator in an existing appropriate data collection vehicle.

In addition to strengthening capacity for direct data collection and estimation of SDG 5.a.1, the strategy also called for generating proxy measures from existing data sources as an interim solution. By analyzing the data sources and producing best possible proxy measures from these, the exercise could give rise to recommendations on how they can better integrate the data requirements for 5.a.1 to meet the data requirement more closely for 5.a.1.

It is worth noting that the work that has been done for producing proxy measures has proven to valuable not only for the obvious effect of increasing the number of countries for which it is possible to estimate the indicator, but also for the thinking exercise that has helped surface some issues that might come up when tailoring the indicator's questions to existing data collection instruments. The proposed improvements of the existing questionnaires also provide a new set of questionnaire modules that could be adapted for data collection instruments that are not specifically designed for the purpose of collecting data on land ownership.

3.3.1. Country studies on assessing potential of existing data collection vehicles for producing data for SDG 5.a.1 estimation

The FAO-UN Women partnership carried out technical reviews of the data systems of ten (10) countries with the aim of identifying suitable data collection vehicle/s for integrating the data requirements of 5.a.1. With recommendations for a technical design (survey/census, questionnaires, respondent selection) for integrating 5.a.1 data requirements in the proposed

Table 2
Data collection vehicles analyzed for the collection of data for SDGi 5.a.1 (Recommended data collection vehicle are highlighted in italic)
Data collection vehicle

			Data collec	ction vehicle			
Country	Agricultural census	Agricultural survey	Population census	Labour force survey (LFS)	DHS/MICS*	Other household surveys	Others
Bangladesh	Agriculture Sample census						
Bolivia	Agricultural Census	National Agricultural					
Chile	National Agricultural and	Survey Intercensal Agricultural				CASEN Household	
Fiji	Forestry census Fiji agriculture Census	Surveys	Population and Housing census			Survey 1. Integrated Agriculture Household Survey 2. Household Income & Expenditure survey	
Kiribati	Agricultural Census	Agricultural Survey	Population and Housing census		MICS – Social development Indicator Survey	Household Income and Expenditure Survey	
Mongolia	Agricultural Census Livestock Census	Women Herders Survey		Labour force Survey (LFS)		Gender and environment survey Household Socioeconomic Survey (HSES)	Establishment Census
Philippines	Census of Agriculture and Fisheries (CAF)			Labour force Survey (LFS) With rider Annual Poverty Indicator Survey (APIS)			Community- based Monitoring System (CBMS)
Samoa	Agriculture Census		Census of Population & Housing	Labour force And school- to-work Transition Survey	DHS-MICS	Household Income and expenditure survey Gender and environment survey	
Solomon islands	National Agriculture Census	National Agriculture Survey	Population and Housing Census	Labour force survey	DHS-MICS	Household income and expenditure survey	
Tonga	National Agriculture Census		Population and Housing census		MICS	•	

^{*}DHS refers to demographic and health survey and MICS refers to multiple indicator cluster survey.

Table 3
Details on recommended data collection vehicles for collecting data for SDGi 5.a.1

	Details on recommended data collection vehicles for collecting data for SDG 5.a.1
Country	Recommended data collection vehicle
Bangladesh	 Agriculture Sample Census. The Bangladesh Agricultural Census 2020 has already been fielded and it included a module to specifically collect data for SDGi 5.a.1. The choice was driven by the fact that the census covered a good number of necessary fields. The indicator's Module was integrated in the sample census, designed to provide estimates for a large number of indicators on the land Ownership including SDG indicator 5.a.1, tenancy, land use, land under temporary and permanent crops, cultivated land, Livestock and poultry farms run on commercial basis, loans taken and their uses, employment in agriculture, agriculture Equipment and ownership, rural transports, cropping pattern and intensity, household food security etc. However, the Sampling frame was insufficient for generating data for SDG indicator 5.a.1. It was revealed that there were some deviations On various issues.
Bolivia	 Agricultural Census. National agricultural survey.
	3. The last Agricultural Census included demographic variables and questions related to land tenure, thus the next Agricultural Census, with appropriate integration of questions consistent with the indicator methodology, could be a suitable vehicle for Indicator 5.a.1.
	4. Agricultural Surveys could also be potentially used; however, they would need more substantial adjustments to be able to Provide data for indicator 5.a.1, including adding questions on land tenure and adjusting the methodology of the sample Design and use a population measure in the sample selection of UPAs, so that the calibration of the expansion factors by Demographic variables can be used.
Chile	 National Agricultural and Forestry Census. Intercensal Agricultural Surveys.
	3. The Agricultural and Forestry Census (CAF, 2021) allows for the construction of a proxy for the measurement of indicator 5.a.1 (Baseline – Year 0). Moreover, it allows the construction of a sampling framework for subsequent monitoring (Year 1, Year 2). The country, after reviewing the limitations of each operation and not burdening just one of them, has found it Appropriate to use the recent redesign of the Intercensal Surveys as the vehicle for collecting information on SDG-i 5.a.1.
Fiji	 Integrated Agriculture Household Survey. The conduct of the Integrated Agriculture Household Survey is scheduled in 2023 and thereafter it will be a 3-year interval Survey. This survey's sampling unit are agricultural households in rural and urban areas. The proposed survey is part of a 10-year survey plan until the next agriculture census.
Kiribati	 Agricultural Census. Agricultural Surveys.
	The agriculture census in Kiribati has been conducted once in every 10 years; the upcoming Agriculture Census 2022 Could provide baseline data and estimates for the indicator 5.a.1 and the required questions could be repeated in subsequent Agriculture surveys conducted annually after the census. Generally, an agriculture census/survey is conducted in agriculture Holdings after identifying the agriculture households. Therefore, it is easier to collect data on agricultural land ownership or Tenure rights of an agricultural household member at individual level in the agriculture census/survey.
Mongolia	1. Agricultural census.
	The Agricultural Census is the recommended data collection instrument for the baseline data for SDG 5.a.1 because it has a Suitable coverage of agricultural households, and it is planned to be conducted in 2022. Questions that reflect the indicator's Methodology need to be integrated in the main questionnaire. 2. Livestock census.
	3. Household Socio-Economic Survey (HSES). It is possible to estimate the indicator by integrating questions on rights over land in the HSES or other nationally Representative sample survey that cover livestock husbandry and crop farming households, that are conducted more Frequently and could provide subsequent estimates.
Philippines	 Census of Agriculture and Fisheries (CAF). The CAF 2022 is recommended to be the data collection vehicle for the first estimation of SDGi 5.a.1. the CAF will be a Sample-based census because of the limited budget approved and provided by the Philippine government in 2022–2023. Using this instrument, the production and release of this indicator can be done between 2023–2024.
	2. Community-Based Monitoring System (CBMS) Survey. The CBMS is a census of all households in a given municipality. The first CBMS is planned to be undertaken by PSA in Mid-2022 for the fifth- and sixth-class municipalities while the other class of cities and municipalities (1st to 4th) will be Covered by the respective local governments, on a voluntary basis. This first survey could be used to test the SDGi 5.a.1 Data items. If the second CBMS will be completely conducted in all classes of cities/municipalities, this can be used to Compute the next SDGI 5.a.1 in the period 2025–2027. The production and release of this indicator can be done between 2026–2027.
	3. Labor Force Survey (LFS) with rider Annual Poverty Indicator Survey (APIS) [LFS-APIS] An alternative is the LFS-APIS that will be conducted in the period 2025–2027. If this data collection activity will be used To collect data for the generation of SDGI 5.a.1, then the LFS and APIS sampling designs must take into consideration the Need for a representative sample of agricultural households.

Need for a representative sample of agricultural households.

Table 3, continued

Country	Recommended data collection vehicle
Samoa	1. Gender and Environment Survey. An agriculture census or survey could have been a good fit to compile baseline data for indicator 5.a.1; however, the Agriculture census completed in 2019 did not include the data requirements. UN Women will support the conduct Of a nationally representative Gender-Environment/Resilience Survey in 2022–23. The survey is a new survey, with The model questionnaire organized into 10 modules [8]. Module 9- Asset ownership allows the collection of data on Ownership of agricultural land based on the recommended questions of the 5.a.1 metadata.
Solomon Islands	 National Agriculture Census. National Agriculture Survey. The National Agricultural Census and Surveys are the most appropriate vehicles for collection of data needed to Estimate SDG indicator 5.a.1, as the process of identifying agricultural households is already built into the design of The census/survey and the questionnaire adopted in the earlier survey. If for some reason it is felt that the changes needed in the household questionnaire cannot be accommodated in the National Agriculture Survey or Census Household Questionnaires, either the Labour Force Survey or the DHS-MICS Could be candidates, but they would have to be significantly modified to obtain the requisite data.
Tonga	1. National Agriculture Census. The Agricultural Census/Survey of 2022 is recommended as the most appropriate data collection vehicle, after Suitable modification, to obtain data required for the estimation of SDG indicator 5.a.1 for the Kingdom of Tonga. This Is because the process of identifying agricultural households is already built into the design of the survey and The questionnaire adopted in the earlier survey. The household questionnaire would, of course, need to be suitably Modified by making provision for the presence of land ownership or secure tenure rights on land to be investigated for Every adult member of the household. However, the modification would be minor in comparison to what would be Needed for other data collection instruments.

data collection vehicle from existing surveys/censuses and a protocol for testing the proposed design, Mongolia integrated the questions in their 2022 Census of Agriculture and the Philippines is piloting a questionnaire for data collection on the indicator in their forthcoming census of agriculture. Bolivia has piloted one for an agricultural survey. These experiences are now being applied to develop census of agriculture questionnaires that integrate data collection for 5.a.1 in some Caribbean countries. Tables 2 and 3 present a summary of the surveys/censuses reviewed and the recommended data collection vehicle/s for each of the 10 countries.

In terms of recurring themes, the country studies showed the following:

- To fast track the production of baseline estimates for 5.a.1, the practical solution is to use the upcoming data collection activities. These are usually the agricultural census (the 2020 World Census of Agriculture Programme), and regular or upcoming agricultural surveys.
- For more regular monitoring, an approach which uses a larger instrument like an agricultural census to estimate a baseline and then lighter surveys like agricultural or general household surveys for subsequent data points has been recommended for several countries.
- Adapting agricultural data collection instruments often requires the integration of a household roster to collect details on household members, in order to identify the relevant agricultural population to

- compute the indicator values according to the indicator methodology. The metadata document [5] shows how this may be done using the parcel approach. The Philippines (to be tested in mid-2022 in the forthcoming Census of Agriculture) and Mongolia (ongoing Census of Agriculture) have integrated household rosters in the questionnaires. Chile and Bolivia are studying the feasibility to integrate the module in intercensal surveys.
- Regularly (in place or planned) conducted non-agricultural household surveys focusing on specific topics such as the LFS, DHS or MICS or multi-purpose surveys such as the Harmonized Living Conditions Surveys (EHCVM) conducted in the 8-country West African Economic and Monetary Union through partnership with the World Bank make these surveys strong candidates for regular monitoring purposes. However, efficient ways of integrating the data required for the production of 5.a.1 in these surveys need to be developed. Indications of how these can be done for the DHS and the EHCVM are discussed in the next section.
- In the absence of short- to medium- term plans for regular data collection, ad hoc surveys may need to be considered, such as the Gender and Environment Survey for Samoa described in Table 2.

With this information, knowledge products are being developed for dissemination to further accelerate the

take-up of data collection and estimation of 5.a.1 by countries.

Besides recommendations for which data collection instruments are most suited for collecting data for 5.a.1 in the specific context of each country, these country studies have resulted also in concrete proposals for modules to be integrated in national data collections and in action plans outlining how to implement the recommendations. More specifically, for all the countries involved a proposal for a specific tailored module has been developed; for the two countries that had the closest upcoming suitable data collections, the Philippines and Mongolia, specific action plans for implementations have been prepared.

3.3.2. Proxy measures from demographic and health surveys

This section presents the proxy measure methodology developed for an initial set of Demographic and Health Surveys phase 7 (DHS-7)¹⁰ survey data and documents the limitations of the proxy measure in terms of how the existing data deviates from the official recommendations.

The discussion focuses on the questions from which data requirements for 5.a.1 are derived. It is to be noted that there are, in general, other factors that need to be considered in order for a non-agricultural survey such as the DHS be suitable for estimating 5.a.1. These factors include the representativeness of the sample in terms of covering agricultural activities and households (e.g., nationally representative includes urban and rural areas on a random basis) and covering the working age population for both the women and men samples. A sample that includes only married couples, for example would be far from representative in terms of 5.a.1 requirements.

3.3.2.1. The DHS-7 surveys

The DHS Program has collected, analyzed, and disseminated accurate and representative data on various topics including population, health, HIV, nutrition, women's economic empowerment and violence against women through more than 400 surveys in over 90 countries since its inception.

This study focuses on the DHS-VII surveys which were fielded starting in 2018. For the calculation of SDG indicator 5.a.1, the sources for the minimum data requirements are specific data items from the three questionnaires of the survey, briefly described below:

- Household Questionnaire (HQ) is used to list all the usual members and visitors in the selected households. Some basic information is collected on the characteristics of each person listed, including their age, sex, and whether the household owns livestock and poultry or owns agricultural land.
- Woman Questionnaire (WQ) is used to collect data on background characteristics (Section 1), employment and gender roles (Section 9) for information on the main occupation of the individuals to identify those who are self-employed in agriculture as well as individual ownership of land (nonagricultural and agricultural land are aggregated).
- Man Questionnaire (MQ) similar to but shorter than the Woman's Questionnaire, is used to collect data on background characteristics (Section 1), employment and gender roles (Section 6), for information on the main occupation of the individuals to identify those who are self-employed in agriculture as well as individual ownership of land (non-agricultural and agricultural land are aggregated).

3.3.2.2. Identifying the agricultural population using DHS data

For the denominator of 5.a.1, we need to identify the agricultural population, which is defined as "adult individuals living in households where at least one member is involved in agriculture as an own account/self-employed worker". Thus, the first step is to identify the agricultural households, where someone in the last year has cultivated any land or raised any livestock or poultry. Although the DHS-VII questionnaire does not explicitly collect this information, there are three pieces of information that could be used for this purpose:

- 1. Whether the household owns any agricultural land (HQ)
- 2. Whether the household owns any livestock or poultry (HQ)
- 3. Employment information of interviewed individuals to identify those who are self-employed in agriculture (WQ and MQ)

Household level ownership of land and/or livestock (1 and 2) is not sufficient to identify those who have been working in agriculture, thus these two are comple-

¹⁰The DHS Program has been implemented in overlapping five-year phases: DHS-1: 1984–1990; DHS-2: 1989–1993; DHS-3: 1992–1998; DHS-4: 1997–2003 (MEASURE DHS); DHS-5: 2003–2008 (MEASURE DHS+); DHS-6: 2008–2013 (MEASURE DHS Phase III); DHS-7: 2013–2018; DHS-8: 2018–2023. Refer to s://dhsprogram.com/Methodology/Survey-Types/DHS-Questionnaires.

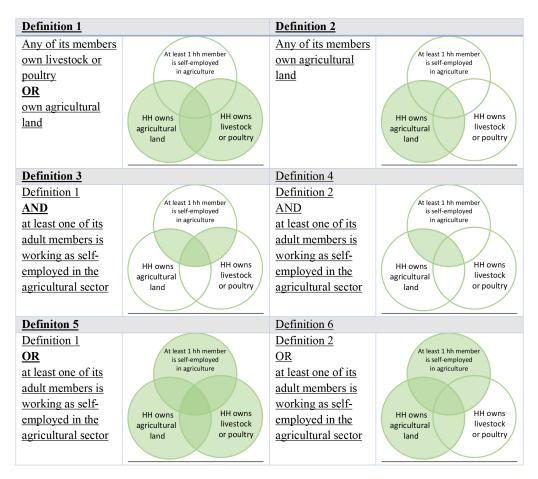


Fig. 2. First six definitions of agricultural households.

mented by taking into account the working sector and status of interviewed individuals (3).

Initially, FAO identified 6 possible definitions derived from the three dimensions above, in which the household level ownership of agricultural land was always taken into account and combined with the other two to find a suitable proxy. These six options are summarized in Fig. 2.

The rationale behind always including the household level ownership of agricultural land as a criterion in the denominator was to mitigate an issue with the numerator, which will be further discussed later. In short, individual questions on land ownership (used for the numerator) are not specific to agricultural land, but refer to any land, thus restricting the denominator to only households with ownership of agricultural land in particular would have helped in improving the proxy.

After these six initial definitions, internal discussions led to the idea that the household ownership of agricultural land could also be moved from defining the agricultural households of the denominator to help discerning individual general landowners from individual agricultural landowners at the numerator level. In other words, instead of restricting the denominator only to households who have some agricultural land (as well as one or two of the two other criteria), we could restrict the numerator only to individuals in agricultural households who possess land themselves and that live in a household with ownership of agricultural land. This opened up to the possibility of 4 further definitions for the denominator, which did not necessarily account for household agricultural land ownership at this stage, these are summarized in Fig. 3.

On review, the closest definition to the metadata would be definition 10, which looks at the individual employment sector and status of the men and women, which is found in the questionnaire usually administered to individuals between 15 and 49 years of age. Thus, any household where at least one of the interviewed members is classified as self-employed in agri-

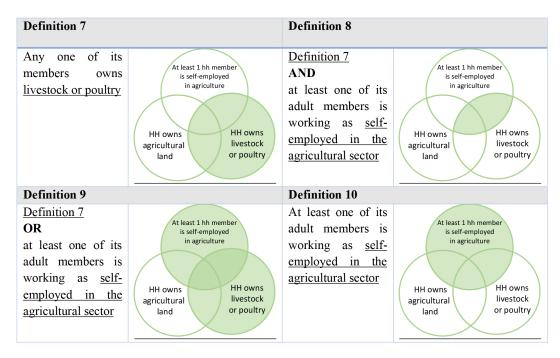


Fig. 3. Four additional definitions of agricultural households.

Answers to the question on main work activity found in the data	Countries	Note
"Agriculture self-employed"	Angola, Cambodia, Cameroon, Guatemala, Haiti, Mali, Myanmar, Nepal, Pakistan, Sierra, Leone, Uganda, Zambia	Not possible to filter wage workers. The result is an overestimate of the proxies generated.
"Agriculture employee"	Albania, Armenia, Ethiopia	Not possible to identify the actual number of non-wage workers. The result, is an underestimate of the proxies generated.
"Agriculture self- employed/employee"	Afghanistan	Not possible to either exclude any wage worker or include any non-wage worker. The result is an underestimate of the proxies generated.
- "Agriculture self- employed" - "Agriculture employee"	Benin, Burundi, Chad, Lesotho, Malawi, Rwanda, Senegal, Tanzania, Zimbabwe	Possible to identify the number of non-wage workers.
"Agriculture"	India, Nigeria	Not possible to either exclude any wage worker or include any non-wage worker. The result is an underestimate of the proxies generated.

Fig. 4. Different types of answers to main work activity found in the data and corresponding limitations.

culture has been identified as an agricultural household. In turn, any adult (18+) member of those households, regardless of direct involvement, is considered

part of the agricultural population, i.e., the denominator of SDG indicator 5.a.1.

3.3.2.3. How women's and men's employment information are collected in the DHS

The indicator's metadata recommends including households where the involvement in agriculture is through self-employment activities at least for one of the members. Thus, it is recommended to filter out the households where all the members that are involved in agriculture are wage workers. Usually, this is achieved by adding another question that specifically asks for the type of employment. However, we do not have precise information on this distinction in the men's questionnaire of the DHS dataset. In fact, although the women's questionnaire includes the question: "Do you do this work for a member of your family, for someone else, or are you self-employed?", the question is not present in the men's questionnaire in all the countries analyzed except for Indonesia.

Despite the inconsistency between the two questionnaires, it is possible to retrieve the employment status of men by analyzing the answers to the question on the main work activity in the men's questionnaire. Unfortunately, the answers to this last question were not collected uniformly across all countries, leading to inconsistency in the responses as summarized in Fig. 4.

3.3.2.4. Implications of the choice of denominator for the estimation using DHS data

The choice of denominator definition has important implications in terms of the sample that can be used to estimate the proxy for SDGi 5.a.1. In the DHS, household level information is collected through the household questionnaire that is administered to all sampled households. Individual level information is collected through the women's questionnaire, which is administered to all eligible women in all households; and through the men's questionnaire, administered to all eligible men in a subsample of households, usually one half or one third.

Whenever we use individual employment information to define agricultural households, and thus we use individual data to define household level characteristics, i.e., definitions 3, 4, 5, 6, 8, 9 and 10, if we estimate the indicator on the whole sample, there will be a bias between households where both men and women have been interviewed and those households where only women have been interviewed. The proxy measure methodology thus uses a subsample of the survey households consisting of households where both men and women are interviewed.

3.3.2.5. Identifying the agricultural landowners using DHS data

The numerator of indicator 5.a.1 is defined as the number of people in agricultural population with ownership or secure rights over agricultural land. To determine whether an individual is said to have ownership or secure rights to agricultural land three conditions (proxies) are defined in the indicator's metadata:

- Proxy 1. Presence of legally recognized documents in the name of the individual (formal documentation).
- Proxy 2. Right to sell (1st alienation right).
- Proxy 3. Right to bequeath (2nd alienation right).

Including alienation rights is necessary to include de facto ownership in the indicator, which is especially relevant in countries where the penetration of formal documentation is low but individuals still hold customary and non-formal ownership rights.

The collection of land ownership information in the DHS survey differs from the recommended methodology for 5.a.1. The DHS questionnaire has three questions that relate to individual land ownership, that are administered through the male and female individual questionnaire:

- 1. Individual reported land ownership: "Do you own any agricultural or non-agricultural land either alone or jointly with someone else?", where the individual self-identifies as the owner.
- 2. Individual reported land ownership documentation: "Do you have a title deed for any of the land you own?", where the individual declares both owning any land and possessing a title deed on any of the land, but it is not known whether their name is on the document.
- 3. Individual documented land ownership: "Is your name on the title deed?", where the individual declares to both own any land and has their name on a legally recognized document. This is the question that is closest to proxy 1 of SDGi 5.a.1. [Proxy 1]

Thus, these three questions posed a few challenges in terms of estimating 5.a.1. First of all, individual land ownership questions do not refer specifically to agricultural land, but they refer to any type of land; this challenge was mitigated by taking into consideration the household level question that was specific on agricultural land ownership:

4. Household reported agricultural land ownership: "Does any member of this household own any agricultural land?", which is found in the household questionnaire. Only individuals who declared having any type of land and at the same time lived in a household that owned agricultural land were considered for the indicator's numerator.

Secondly, no alienation rights data are collected, which could imply a significant loss of information on individuals who might be the de facto owners and exercise ownership rights even if they do not have a document.

Given the above discussion, three different approaches for the calculation of the numerator were evaluated based on the availability of proxies in the DHS as described in Fig. 5.

Whenever the three proxies are not available, the recommendation from 5.a.1's methodology is to prefer the most inclusive option, to include non-formal and customary forms of ownership. Using option B or option C would mean to exclude many situations where non-formal but de facto ownership is relevant to women's and men's empowerment. Thus, option A has been selected as the one providing the best approximation of SDGi 5.a.1.

3.3.2.6. Recommendations for including SDGi 5.a.1-specific questions into DHS

DHS surveys have the potential to be a valuable source of data to estimate SDGi 5.a.1. The discussion in this paper has touched upon how the available data can be used to approximate the estimate of the indicator, albeit with a few important limitations. Some can be easily solved and some are more difficult to overcome—for instance the fact that relevant questionnaires are administered to an age-defined subset of the population (usually 15–49 years, for example, for women). We would like to offer some recommendations on how to revise the existing DHS questionnaire to include all the data requirements to estimate SDGi 5.a.1.

The main limitation to the identification of the denominator, i.e. the agricultural population, lies in the different ways employment questions are collected for men and for women. Collecting a question regarding the type of employment (whether the individual works for a family member, for someone else or is self-employed) not only for female respondents but also for male respondents would eliminate this issue. The proposal for improvement would simply entail adding one question in the male questionnaire to reflect the same structure as the female questionnaire, as layed out in Fig. 6, where the proposed addition is highlighted in green.

In terms of the numerator, there are two main limitations. First, land ownership questions are not specif-

ically referring to agricultural land, but rather refer to both non-agricultural and agricultural land together. Asking the same 3 existing questions separately for non-agricultural and agricultural land would allow to identify agricultural landowners and discern them from other types of landowners. The second limitation is found in the lack of questions on alienation rights, which means that the survey does not capture a very important section of de-facto ownership, which proves particularly relevant for female landownership in many countries; within the flow of the current questionnaire, this dimension could be easily captured by adding two questions for each type of land that is collected. The proposal is layed out in Fig. 6 where changes and additions are highlighted in green.

The two proposals in Figs 6 and 7 provide a simple and effective way to align the current questionnaires to the SDGi 5.a.1 recommended methodology which allows for a good estimation of the indicator. Individual countries may wish to expand on this proposal and add questions on the type of land ownership, to be able to disaggregate the indicator by type of tenure, for instance freehold tenure, customary tenure and so on. Such an exercise would need to be preceded by an analysis of the existing land tenure system in the country and corresponding adaptation of the questionnaire. Then, a question on the type of tenure should follow question 1 of proposal 7, and questions 2–5 should be repeated for each type of tenure.

3.3.3. Proxy measures from the EHCVM

The eight member states¹¹ of the West African Economic and Monetary Union (WAEMU) have conducted a project in collaboration with the World Bank to harmonize and modernize living conditions surveys. As a result, in 2018, each of the eight countries conducted the Enquête Harmonisée sur les conditions de vie des ménages (EHCVM)¹² or Harmonized Living Conditions Surveys.

The harmonized household questionnaire is wide ranging, as it collects information on the socio-demographic characteristics of household members, education, general health, employment and other income, savings and credit, food consumption and security, household expenditures, non-agricultural enterprises, housing, household assets, transfers, shocks and

¹¹Benin, Burkina Faso, Côte d'Ivoire, Guinea Bissau, Mali, Niger, Senegal and Togo.

¹²Questionnaires and data are available @ https://phmecv.uemoa. int/nada/index.php/catalog (last accessed on 15 January 2022).

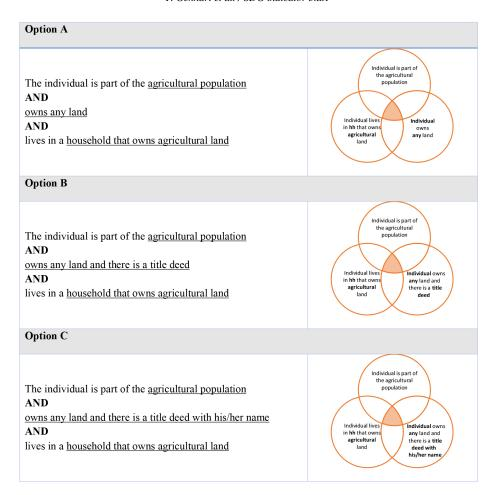


Fig. 5. Three definitions of agricultural landowners.

Current questions for capturing the agricultural population (5.a.1 denominator) in the individual male and female questionnaires

Female questionnaire:

- 1. What is your occupation? That is, what kind of work do you mainly do?
- 2. Do you do this work for a member of your family, for someone else or are you self-employed?

Male questionnaire:

1. What is your occupation? That is, what kind of work do you mainly do?

Proposed questions for capturing the agricultural population (5.a.1 denominator) in the individual male and female questionnaires

Female questionnaire:

- 1. What is your occupation? That is, what kind of work do you mainly do?
- 2. Do you do this work for a member of your family, for someone else or are you self-employed?

Male questionnaire:

- 1. What is your occupation? That is, what kind of work do you mainly do?
- 2. Do you do this work for a member of your family, for someone else or are you self-employed?

Fig. 6. Proposal for improving questions capturing the agricultural population according to 5.a.1 definitions.

Current questions for capturing agricultural landowners (5.a.1 numerator) in the individual male and female questionnaires

Both non-agricultural and agricultural land [in both male and female questionnaires]:

- 1. Do you own any agricultural or non-agricultural land either alone or jointly with someone else?
- 2. Do you have a title deed for any of the <u>land</u> you own?
- 3. Is your name on the title deed?

Proposed questions for capturing agricultural landowners (5.a.1 numerator) in the individual male and female questionnaires

Agricultural land (necessary for 5.a.1) [in both male and female questionnaires]:

- 1. Do you own any agricultural either alone or jointly with someone else?
- 2. Do you have a title deed for any of the agricultural land you own?
- 3. Is your name on the title deed for any of the agricultural land?"
- 4. Do you have the right to sell any agricultural land either alone or jointly with someone else?
- 5. Do you have the right to bequeath any agricultural land either alone or jointly with someone else?

Non-agricultural land [in both male and female questionnaires]:

- 1. Do you own any non-agricultural either alone or jointly with someone else?
- 2. Do you have a title deed for any of the non-agricultural land you own?
- 3. Is your name on the title deed for any of the non-agricultural land?"
- 4. Do you have the right to sell any non-agricultural land either alone or jointly with someone else?
- 5. Do you have the right to bequeath any non-agricultural land either alone or jointly with someone else?

Fig. 7. Proposal for improving questions capturing land ownership according to 5.a.1 definitions.

coping strategies, safety nets, agriculture, fishing and subjective poverty.

For the calculation of SDG indicator 5a1, the EHCVM surveys' potentially relevant sections of the questionnaire are:

Section 1: Socio-demographic characteristics of the household, for information on the age and sex of the individuals.

Section 4: Employment, for information on the main and secondary occupation of the individuals to identify those who are self-employed in agriculture.

Section 16A: Fields and parcels, for information on the household's engagement in agriculture as well as on the individual ownership of agricultural land.

Section 17A: Livestock, for information on the household's engagement in livestock raising activities

3.3.3.1. Identifying the agricultural population using EHCVM data

With reference to the key requirements for estimating indicator 5.a.1 and its sub-indicators, the EHVCM collects three types of information that could be used to identify agricultural households:

- 1. Employment data of individual household members (Section 4 employment). 13
- 2. Whether at least one member of the household has cultivated any land during the winter season (Section 16A fields and parcels).¹⁴
- 3. Whether at least one member of the household owned or raised any livestock in the past 12 months (Section 17A livestock)¹⁵

There are three main challenges in identifying the denominator arising from this structure of the EHVCM survey questionnaire:

First of all, although it fits the definition, Section 17A cannot be used for purposes of identifying the denominator of SDG indicator 5.a.1. The reason is that the individual ownership questions are located in the "fields and parcels" (Section 16A) section of the survey, and thus they are administered only to households

¹³Questions for primary job: Q4.06, Q4.27, Q4.30c and Q4.39.

¹⁴Q16A.00. Est-ce qu'au moins un membre du ménage a cultivé des terres, lui appartenant ou non, au cours de la campagne hivernale %campagneAgricole%? [Q16A.00. Did at least one member of the household cultivate land, whether or not they owned it or not, during the winter season? %farming year%?].

¹⁵Q17A.00. Au cours des 12 derniers mois, est-ce que le ménage ou un de ses membres a possèdé ou élèvé des animaux qui lui appartiennent ou qui appartiennent à un autre ménage? [Q17A.00. During the past 12 months, has the household or any of its members owned or raised animals that belong to it or that belong to another household?].

A household is considered agricultural if any of its members has cultivated any land in the winter season

[Note that the assumption is that the set of people where at least one member has cultivated land in the winter season (green circle) is very similar to the set of people who are self-employed in agriculture, at least for the winter season]

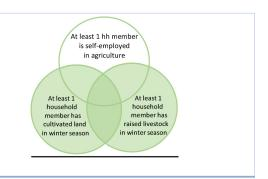


Fig. 8. Operational definition of agricultural households for 5.a.1 in EHVCM surveys.

that have been identified as cultivating land. Livestockonly households cannot be included in the denominator because their members' numerator status is undefined since they are not asked about their ownership of land. Thus, the proxy for 5.a.1 estimated using this survey will have the limitation of having a denominator and thus a reference population restricted to crop farming households only.

Secondly, the question in Section 16A that identifies households where at least one member has cultivated land has a shorter reference period, the winter season, than recommended by the indicators' metadata, the past 12 months, and this represents a limitation of the estimate computed using these surveys.

And thirdly, although Section 16A does not explicitly consider only individuals who are self-employed in agriculture, it still implicitly does so by collecting information based on a roster of parcels cultivated by the household. The tenure options of these parcels are: owner, free loan, tenant farming, sharecropping, pledge or other, clearly indicating that agricultural wage workers are not captured by this section. For simplicity, it was decided not to use employment information from Section 4 to further confirm whether they were selfemployed. Households that are self-employed in agriculture in Section 4 but at the same time they are not captured in Section 16A will still be excluded given that they were not asked ownership questions. Households who are involved in agriculture exclusively through wage work would not be captured by Section 16A in the first place.

Given the challenges and considering the limitations above, only adult individuals who live in households who declare cultivating land in Section 16A were included in the denominator of 5.a.1, the main driver of this decision was the placement of ownership questions only in that section. For a visualization of this operational definition, refer to Fig. 8.

3.3.3.2. Identifying the agricultural landowners using EHCVM data

As defined in Section 2, to capture the individual ownership of agricultural land, the methodology for SDG indicator 5.a.1 recommends identifying individual land ownership through the collection of the three proxies of ownership rights. Collecting data on alienation rights allows to capture the de facto owners of agricultural land even in contexts where legal documentation is not widespread.

After having identified the data source of the denominator, i.e. the agricultural population, we need to identify the data source for the numerator of 5.a.1, namely the adult men and women in the agricultural population who are owners of agricultural land. Individual ownership of agricultural land in EHCVM surveys is collected for each of the parcels listed in the "fields and parcels" section¹⁶. For each parcel declared by the household, respondents are asked four relevant questions regarding the ownership, that allow both for identification of individual reported owners, as well as individual documented owners of the parcels.

- Tenure
 - 1. What is the tenure of this parcel? [1 Owner/2 Free loan/3 Tenant Farming/4 Sharecropping/5 Pledge/6 Other]¹⁷
- Reported ownership (asked only if the tenure is "1
 Owner"):
 - 2. What is the name of the owner of the parcel?¹⁸

¹⁶Section 16, the roster of parcels is created through: Q16A.00 "Did at least one member of the household cultivate any land, whether owned or not, in the during the winter season %farming season%?".

¹⁷Q16A.10. Quel est le mode d'occupation de cette parcelle? [1 – Propriétaire/2 – Prêt gratuit/3 – Fermage/4 – Métayage/5 – Gage/6 – Autre].

¹⁸(if Q16A.10 == 1) Q16A.11. Quel est le nom du propriétaire de la parcelle? Asked only to those who answered "owner" to the previous question on tenure types.

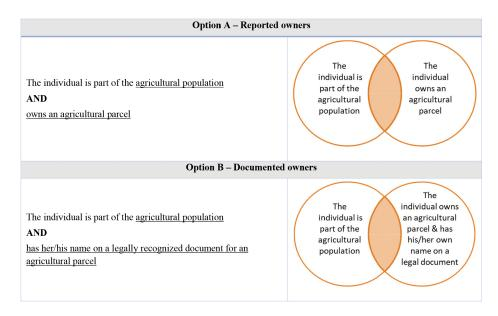


Fig. 9. Two definitions of agricultural landowners in EHCVM surveys.

Current questions for capturing agricultural landowners (5.a.1 numerator)

Household questionnaires:

- 1. What is the tenure of this parcel?
- 2. (If q1 = owner) What is the name of the owner of the parcel?
- 3. (If q1 = owner) Do you have a legal document (title, deed, certificate, etc.) that affirms your possession of this parcel?
- 4. (If q1 = owner & q3 = existing document) Which household members are listed on this legal document?

Proposed questions for capturing agricultural landowners (5.a.1 numerator)

Household questionnaires:

- 1. What is the tenure of this parcel?
- 2. (If q1 = owner) What is the name of the owner of the parcel?
- 3. (If q1 = owner) Do you have a legal document (title, deed, certificate, etc.) that affirms your possession of this parcel?
- 4. (If q1 = owner & q3 = existing document) Which household members are listed on this legal
- 5. (If q1 = owner) Which household member has the right to sell this [PARCEL], either alone or jointly with someone else?
- 6. (If q1 = owner) Which household member has the right to bequeath this [PARCEL], either alone or jointly with someone else?

Fig. 10. Proposal for improving questions capturing land ownership in EHCVM surveys according to 5.a.1 definitions.

Documented ownership (asked only if the tenure is "1 – Owner"):

Do you have a legal document (title, deed, certificate, etc.) that affirms your possession of this parcel? [1 – Land title/2 – Farming permit/3 – Ver-

bal statement/4 – Lease/5 – Sales agreement/6 – Other/7 – None|19

¹⁹Q16A.13. Avez-vous un document légal (titre, acte, certifi-

Which household members are listed on this legal document $?^{20}$

These questions allow for two options for the identification of landowners, these two options are visualized in Fig. 9.

Broadly speaking, Option A, reported ownership or possession, is relatively less reliable than Option B, documented ownership. However, in a situation of scarce data on formal documentation along with missing information on alienation rights, reported ownership is a useful alternative for comparing ownership between men and women without excluding de-facto ownership. Thus, in this case individuals identified as being the reported owners (as shown in option A) are considered as owners for the numerator of SDG indicator 5.a.1. Using option B would mean to exclude many situations where non-formal but de facto ownership is relevant to women's and men's empowerment.

3.3.3.3. Which type of land is captured by the EHCVM surveys

It is important to note that an important limitation of EHCVM surveys concerns the identification of agricultural land, as defined in Section 2.

The EHCVM questionnaire asks to list all the field and parcels that have been exploited by someone in the household, thus covering LU1 and LU4; however it does not include pasture land (LU2 and LU5) and fallow land (LU3). Thus, the numerator will be underestimated since the survey does not collect information on some subcategories of agricultural land.

3.3.3.4. Recommendations for including SDGi 5.a.1-specific questions into EHCVM

EHCMV surveys have the potential to be a valuable source of data to estimate SDGi 5.a.1. The discussion in this section has touched upon how the available data can be used to approximate the indicator, albeit with a few important limitations. We would like to offer some recommendations on how to integrate the existing EHCMV questionnaire to include all the data requirements to estimate SDGi 5.a.1:

- 1. All members of the agricultural population, which includes crop farming and livestock raising households, should be asked about their ownership of agricultural land. At the moment, only the former are captured, thus the recommendation is to create a roster of parcels by asking both Section 16A households (crop farming) and Section 17A (livestock) households in order to collect ownership data. Ideally, it should also include a question to verify that the agricultural work is carried out as own-account work or work for household members and not as salary work.
- Agricultural land includes also land that is temporarily fallow, as well as temporary and permanent meadows and pastures, thus we recommend including parcels with these 3 types of land use to the roster of parcels collected for ownership data collection. Currently, only parcels with temporary and permanent crops are covered.
- 3. The reference period for agricultural activities often refers to two seasons, about 12 months, to capture all households that might be involved in agriculture. The recommendation is to increase the reference period of the crop section to past 12 months or last 2 seasons.
- 4. Alienation rights are fundamental when trying to capture the de-facto ownership in contexts where documentation is not widespread. In these contexts, understanding who holds the rights to sell and to bequeath the land has proved to be particularly relevant. Capturing these two important dimensions is easily achieved through the addition of two questions to the current questionnaire. The proposal is layed out in Fig. 10, where changes and additions are highlighted in green.

These four recommendations provide an effective way to align the current EHCVM questionnaires to SDG 5.a.1's methodology.

4. Conclusion and ways forward

This paper highlights major partnership initiatives engaging custodians and partner agencies of SDG indicator 5.a.1. The methodological outputs of these initiatives – the 50x2030 initiative, the joint survey instrument for 5.a.1 and the related indicator 1.4.2 and the UN Women-FAO support to countries around 5.a.1 are, for now, still loosely connected components of a whole. Increased coordination and collaboration is an essential

cat etc.) qui affirme votre possession de cette parcelle ? [1 – Titre foncier/2 – Permis d'exploiter/3 – Procès-verbal/4 – Bail/5 – Convention de vente/6 – Autre/7 – Aucun].

 $^{^{20}}$ (if 16A.13 <= 6) 16A.14 Quels sont les membres du ménage qui figurent sur ce document légal? Asked only to those who have reported some document in the previous question.

strategy for accelerating the increase in data collection for these indicators.

The survey tools of the 50x2030 Initiative demonstrate that integrated data collection on 5.a.1 and other related indicators (1.4.2, 2.3.1, 2.3.2, 2.4.1) in a programme of surveys is doable and thus highly cost-effective. The work of FAO, World Bank and UN-Habitat on the joint survey questionnaire enhances the analytical utility of the data collected for gendered landuse rights, including agricultural land. The increased utility of data from the integrated survey programmes being developed and supported also holds.

The exploratory studies carried out in 10 countries show that adapting the recommended methodology (given the various studies and guides available) for collecting data on 5.a.1 is rather straightforward and may simply be a matter of prioritization and advocacy. The collective experiences of countries who have started applying the methodology and using the tools that have been developed demonstrate to other countries that it can be done.

The paper also demonstrates through the UN Women-FAO initiative, the potential of proxy measures (DHS and EHCVM), initially as interim measures, could be further explored for other household surveys. But also, with judicious changes in the questionnaire of the data sources (add: LFS, LSMS, MICS), a programme for sustainability of data collection may be possible.

Annex. Definitions and terms for understanding SDG indicator 5.a.1.

The basic concepts and terms essential to collecting data needed to compute SDG indicator 5.a.1 are the following:

- (5) Agricultural land.
- (6) Agricultural household.
- (7) Agricultural population.
- (8) Ownership or secure rights over agricultural land.

Agricultural land. Land is considered 'agricultural land' according to its use. The classes and definitions of land use are based on the classification of land use for the agricultural census recommended by the World Programme for the Census of Agriculture 2020.²¹

Agricultural household. Ownership or secure rights over agricultural land are specifically relevant to individuals whose livelihood relies on agriculture. These individuals are identified by way of whether their household²² can be classified as an agricultural household which for purposes of calculating indicator 5.a.1 is characterized by the following:

 At least one member of the household operated land for agricultural purposes or raised livestock over the past 12 months regardless of the final purpose of production.

and

 At least one member of the household operated land for agricultural purposes or raised livestock as an own-account worker.

The definition considers that since agricultural land includes both crop land (LU1-LU4) and meadows and pastures (LU5), ownership or secure rights over agricultural land are relevant for households operating land and/or raising livestock. Engagement in forestry, logging, fishing and aquaculture activities is not included because the focus of the indicator is on agricultural land.

Households who own or have secure rights over agricultural land but did not farm the land nor used the land in raising/tending livestock during the reference period are excluded, because the indicator focuses on households whose livelihood is linked to practicing agriculture.

The long reference period – previous 12 months – allows to capture agricultural households even when data collection occurs during the off-season or when households are not engaged in agricultural activity at the time of the survey. That is, since agricultural work is highly irregular and strongly affected by seasonality, a short reference period would exclude such households.

The second criterion for a household to be classified as an agricultural household for purposes of computing the sub-indicators 5.a.1(a) and 5.a.1(b) is that at least one household member farms or raises livestock as an own-account worker (or, is self-employed in agriculture). Thus, information on the status in employment and, for those employed, the industry in which they are employed, and their occupation need to be collected for each member of the household.

Agricultural population. The reference population for indicator 5.a.1 is the population of adult individuals living in agricultural households (as defined above). For purposes of international comparability, the recom-

²¹FAO. 2015. World Programme for the Census of Agriculture 2020- Volume 1: Programme, concepts and definitions. FAO Statistical Development Series 15, paras 8.2.13–8.2.28.

²²Household is defined according to the United Nations Principles and Recommendations for Population and Housing Censuses, Revision 3 @ https://unstats.un.org/unsd/publication/seriesM/Series_M67rev3en.pdf.

mended definition of "adult" is a person who is 18 years old or older. Once a household is classified as an 'agricultural household', all the adult household members are considered as part of the reference population (to be referred to simply as the "agricultural population" in this document).

Ownership of agricultural land and secure rights over agricultural land.

To determine whether an individual is said to have ownership or secure rights to agricultural land three conditions (proxies) are considered:

Formal documentation.

Proxy 1- Presence of legally recognised documents in the name of the individual

Alienation rights:

Proxy 2- Right to sell

Proxy 3- Right to bequeath

Legally recognized or formal documentation. Proxy 1 refers to the existence of any document that an individual can use to claim property rights before the law over an asset by virtue of the individual's name being listed as owner/co-owner or holder/co-holder on the document

It is not possible to provide an exhaustive list of documents that could be considered as formal proof of ownership (for private property systems) or secure tenure rights (for state-owned or communal land systems) across countries. Examples of common relevant legal documents are provided in [5].

Alienation rights. In the absence of formal written documentation alienation rights over land, which can be present even in contexts where tenure rights are not formally documented, can serve as a proxy for ownership or secure rights. Alienation is defined as the ability to transfer a given asset during lifetime (Proxy 2- right to sell) or after death (Proxy 3- right to bequeath).

The "right to sell" refers to the ability of an individual to permanently transfer the asset in question in return for cash or in-kind benefits.

The "right to bequeath" refers to the ability of an individual to pass on the asset in question to other person(s) after their death, by written will, oral will (if recognized by the country) or when the deceased left no will, through intestate succession.

It is recommended that data on all three proxies be collected for purposes of compiling indicator 5.a.1.

Acknowledgments

The paper was undertaken in the context of the project Support to national statistical systems to report on SDG indicator 5.a.1 under the Women Count programme of UN Women and the FAO umbrella programme on SDGs. The authors appreciate the technical support from Rea Jean Tabaco and Jessamyn Encarnacion. The authors acknowledge the national consultants who carried out the assessment studies mentioned in the paper.

References

- Zezza A, Gourlay S, Molini V. Closing the data gap in agriculture through sustainable investment in the data value chain: Realizing the vision of the 50x2030 initiative. Statistical Journal of the IAOS. 2022; 38: 57-62. DOI: 10.3233/SJI-220933.
- [2] Villarino MEJ, Tejada MGB, Patterson SE. From agricultural statistics to zero hunger: How the 50x2030 initiative is closing data gaps for SDG2 and beyond. Statistical Journal of the IAOS. 2022; 38: 63-73. DOI: 10.3233/SJI-210904.
- [3] Bolliger F, Bako D, Brunelli C, Georgieva N, et al. The 50x2030 initiative and production of SDG 2 indicators: Country challenges and experiences. Statistical Journal of the IAOS. 2022; 38: 75-95. DOI: 10.3233/SJI-210913.
- [4] Brunelli C and Gourlay S. Individual land rights: Filling data gaps with the 50x2030 initiative. Statistical Journal of the IAOS. 2022; 38: 111-124. DOI: 10.3233/SJI-210907.
- [5] United Nations. SDG indicator metadata (for 5.a.1- last updated 2022-07-07). https://unstats.un.org/sdgs/metadata/files/ Metadata-05-0a-01.pdf.
- [6] 50x2030 Initiative (https://www.50x2030.org/about). A guide to 50x2030 survey tools and SDG indicator 5.a.1: Measuring gender parity in ownership and tenure rights over agricultural land. https://www.50x2030.org/sites/default/files/resources/ documents/2021-09/SDG%205a1%20in%2050x2030%20final %2010.08.2021.pdf.
- [7] FAO, The World Bank, UN-Habitat. Measuring Individuals' Rights to Land: An Integrated Approach to Data Collection for SDG Indicators 1.4.2 and 5.a.1. Washington, DC. https:// www.fao.org/publications/card/en/c/CA4885EN/.
- [8] UN Women. Model Questionnaire: Measuring the nexus between gender and environment. https://data.unwomen.org/sites/ default/files/documents/Publications/Model-Questionnaire-Gender-Environment.pdf.